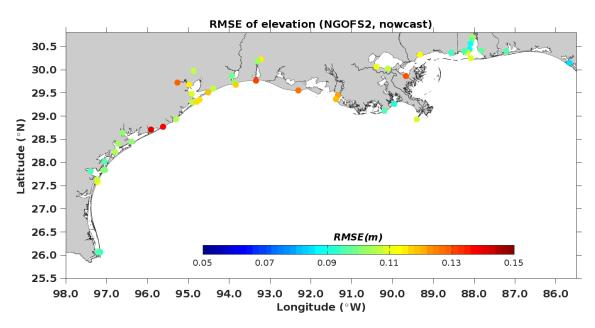
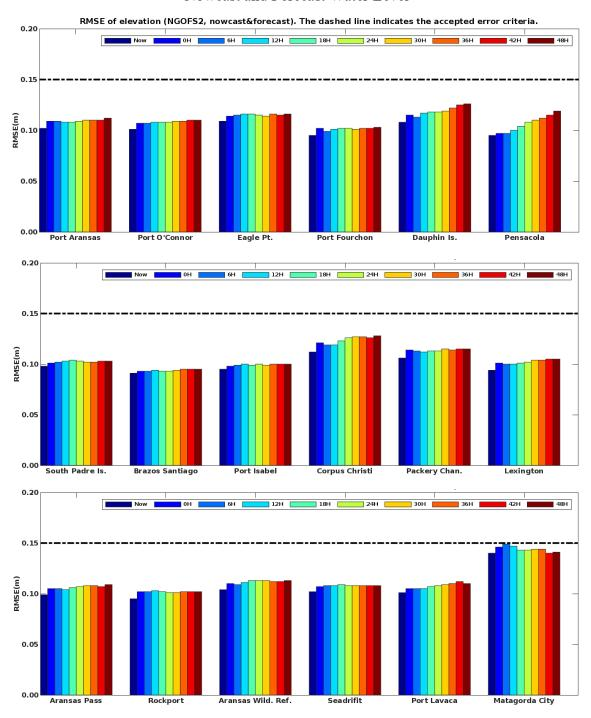
The upgraded Northern Gulf of Mexico Operational Forecast System (NGOFS2) uses the Finite Volume Community Ocean Model (FVCOM), developed by University of Massachusetts at Dartmouth, as its core hydrodynamic model. NGOFS2 model domain combines the previous Northern Gulf of Mexico (NGOFS), Northeastern Gulf of Mexico (NEGOFS) and Northwestern Gulf of Mexico (NWGOFS), and extends into the Mississippi River up to Baton Rouge, Lake Pontchartrain, Barataria Bay, the Corpus Christi Bay intracoastal waterways, and along about 450 km Mexican coast. It became operational in March 2021 to provide nowcast and forecast guidance of water levels, currents, water temperature and salinity four times per day. CO-OPS produced NGOFS2 uncertainty estimates by running NOS standard skill assessment tools (Hess et al., 2003; Zhang et al. 2009) from NGOFS2 quasi-operational run output. The accepted error criteria for skill assessment are 0.15 m for water level, 0.26 m/s for current speed, 22.5 degree for current direction, 3.0 °C for water temperature, and 3.5 psu for water salinity.

The figures below show the Root Mean Square Error (RMSE) of the NGOFS2 water levels, currents, water temperature, and salinity of the quasi-operational nowcast and forecast runs from 1/1/2020 through 12/31/2020. (It should be noted that in 2020, the Hurricanes Hannah, Laura, Sally, and Zeta and tropical storms Cristobal, Marco, Beta, and Delta made landfall in NGOFS2 model domain coastline.). More details about NGOFS2 are described in NOAA Technical Report (xxxx).

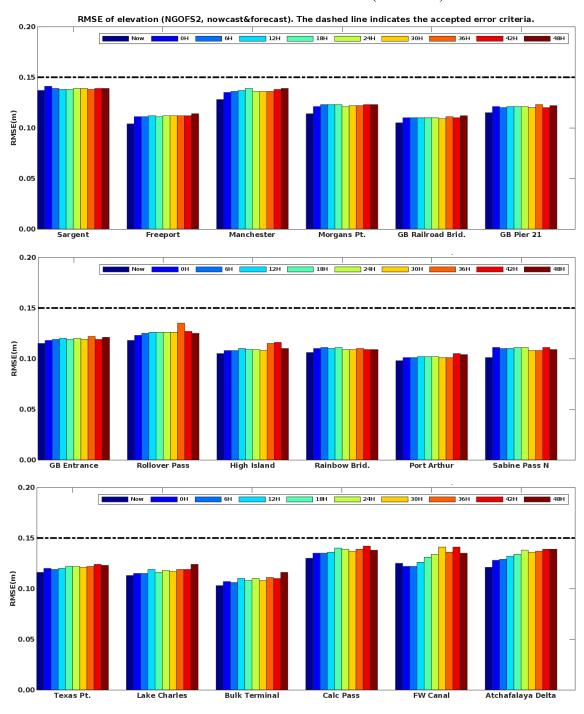
Nowcast Water Level



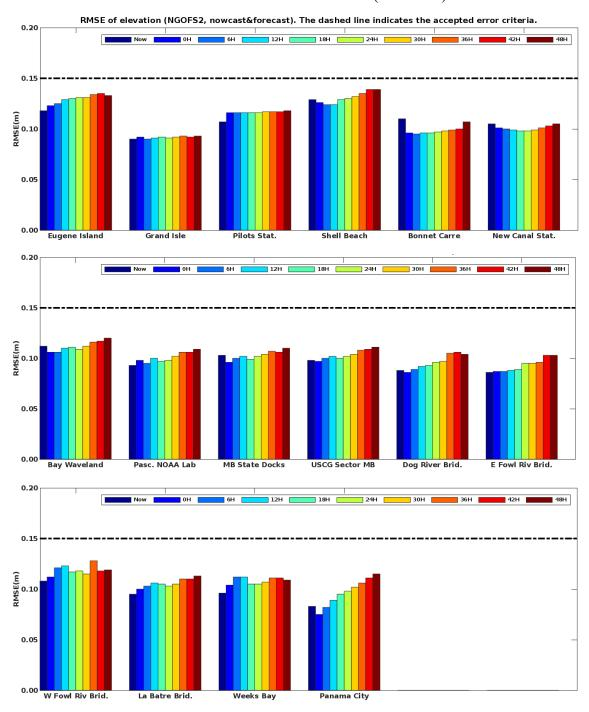
Nowcast and Forecast Water Level



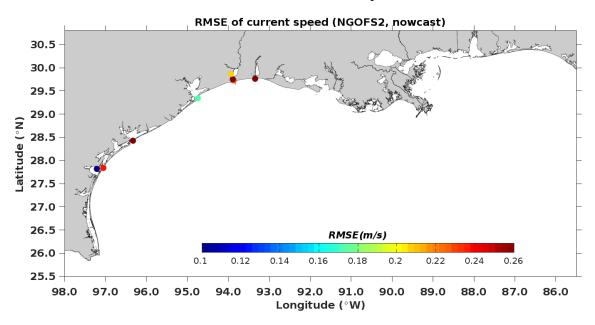
Nowcast and Forecast Water Level (continued)



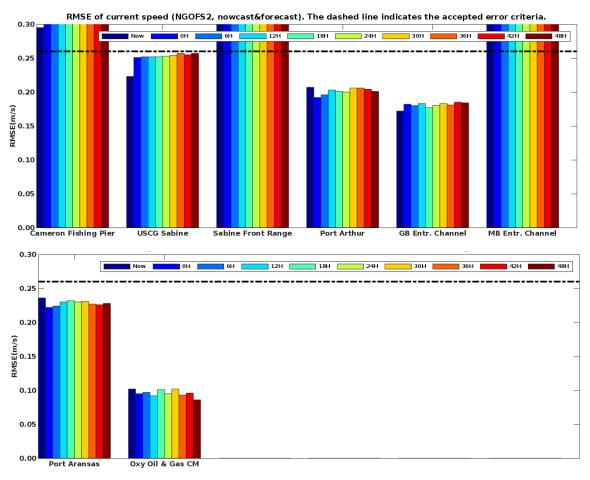
Nowcast and Forecast Water Level (continued)



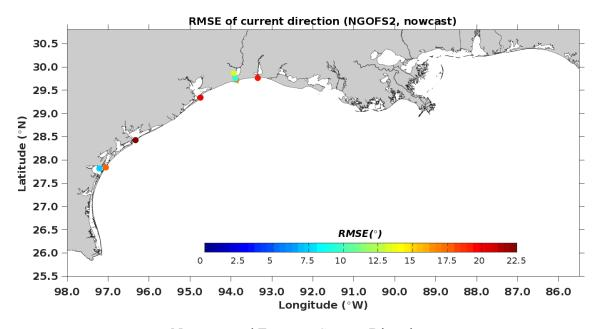
Nowcast Surface Current Speed



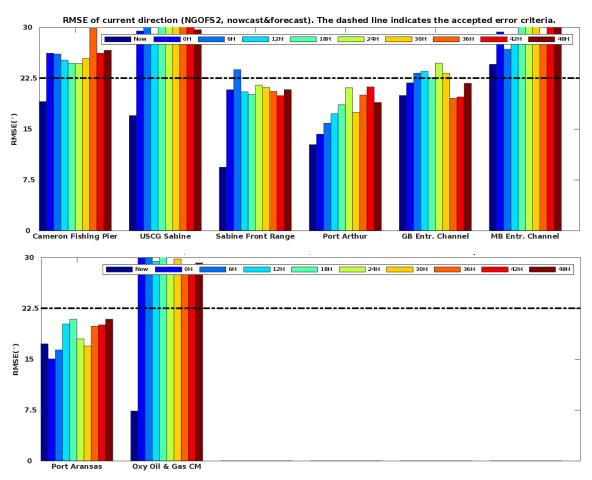
Nowcast and Forecast Surface Current Speed



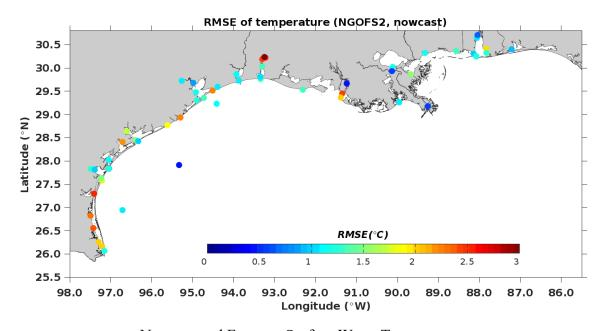
Nowcast Surface Current Direction



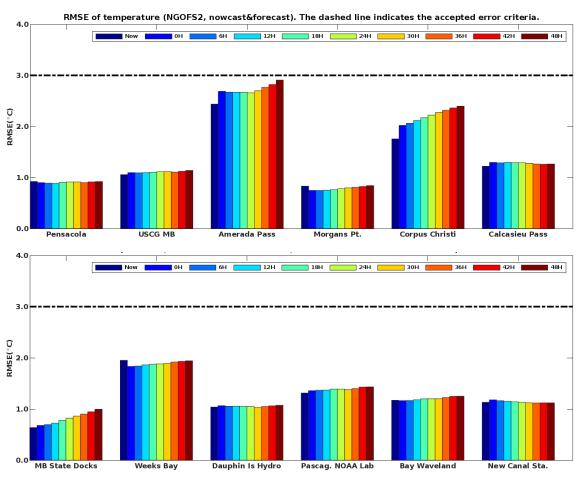
Nowcast and Forecast Current Direction



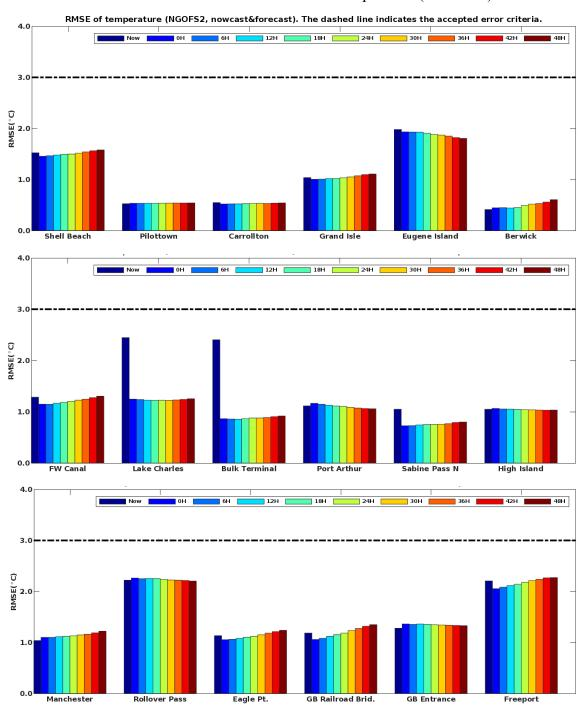
Nowcast Surface Water Temperature



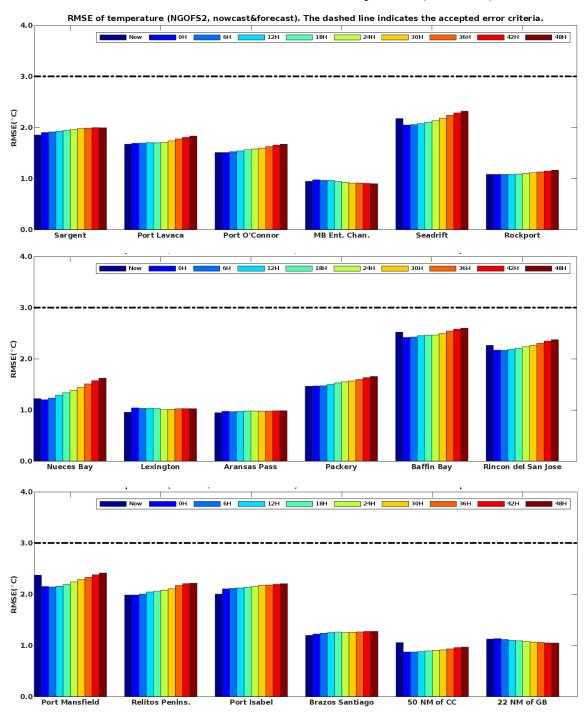
Nowcast and Forecast Surface Water Temperature



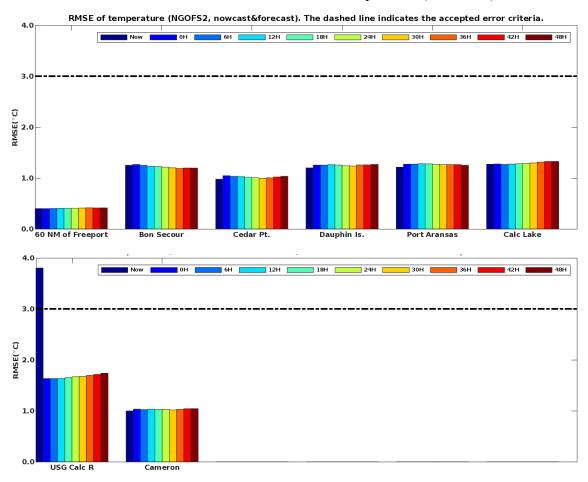
Nowcast and Forecast Surface Water Temperature (continued)



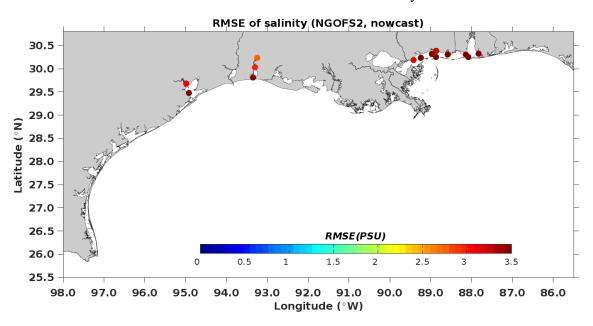
Nowcast and Forecast Surface Water Temperature (continued)



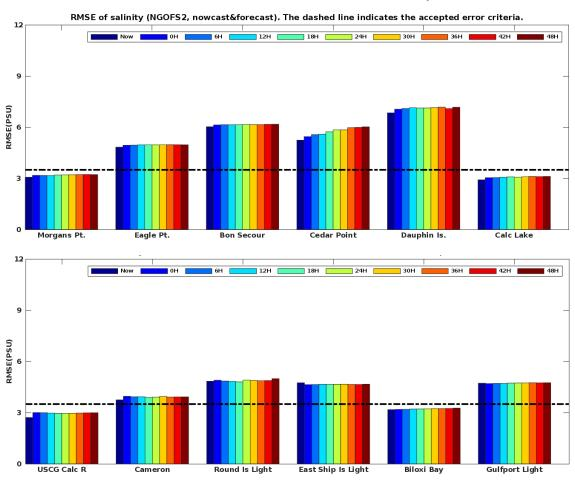
Nowcast and Forecast Surface Water Temperature (continued)



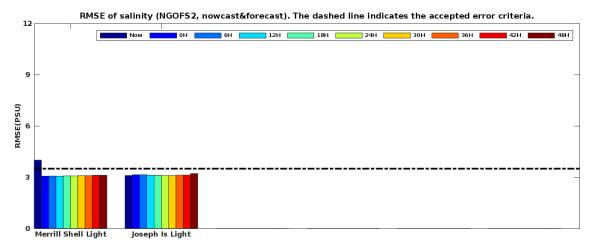
Nowcast Surface Water Salinity



Nowcast and Forecast Surface Water Salinity



Nowcast and Forecast Surface Water Salinity (continued)



REFERENCES

Hess, K.W., T.F. Gross, R.A. Schmalz, J.G.W. Kelley, F. Aikman, F. Wei, and M.S. Vincent, 2003. NOS Standards for Evaluating Operational Nowcast and Forecast Hydrodynamic Model Systems. NOAA Technical Report *NOS CS 17*, National Oceanic and Atmospheric Administration: Silver Spring, MD, USA.

Zhang, A., K. Hess, E. Wei, and E. Myers, 2009. Implementation of model skill assessment software for water level and current in tidal regions, NOAA Technical Report, *NOS CS 24*, National Oceanic and Atmospheric Administration: Silver Spring, MD, USA.